IWMP



NAME OF ACTIVITY : AWARENESS PROGRAMME UNDER CAPACITY BUILDING

LOCATION : KOREPARA VILLAGE

C& RD BLOCK : RESUBELPARA
WATERSHED : CHIJAGANG
PROJECT : IWMP III

DISTRICT : NORTH GARO HILLS



PERIPHERAL BUNDING UNDER WAH UMLYNGDOH IWMP IX, EAST KHASI HILLS




ACTIVITY- COUNTOUR BUNDING, BATCH-II (IWMP-IV)
WATERSHED- LOWER UMPIH WATERSHED
VILLAGE- MAWTARI MYRDON
C&RD BLOCK-UMSNING
DISTRICT- RI BHOI



BENCH TERRACING AT MAWLUM RIM UNDER UMRAPIONG WATERSHED IWMP-IV, EAST KHASI HILLS

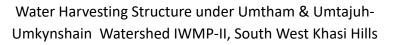


IRRIGATION DAM AT UPPER AJU MICRO WATERSHED IWMP-XII, SANJENGPARA, WEST GARO HILLS



WATER HARVESTING STRUCTURE AT CHIDEKGRE, RINGGI BISIK MICRO WATERSHED, IWMP-V, WEST GARO HILLS







EPA-Footh Path under Umit Umsohphlang Watershed IWMP-III, South West Khasi Hills






Livelihood Activities - Distribution of tailoring at Umsawnoldhi & Langpadon under IWMP - VII (Batch - III), Ri Bhoi



Rearing of Eri Silk Worm at Mawtynrong, B-III (IWMP-VIII) West Khasi Hills



Boulder Sausage Protection wall at Rongal Watershed, East Garo Hills IWMP-II



C.C.Dam across Chiko Stream at Samin Indikkim under Lower Rongal Watershed, East Garo Hills IWMP-VIII



NAME OF THE PROJECT NAME OF ACTIVITY LOCATION C& RD BLOCK DISTRICT : NGH-IWMP-III (Derik Watershed

:Training Programme under Capacity Building

:Bekbekgre Village

:Resubelpara

:North Garo Hills






Name of Watershed : Name of Work : Project No. District : Chipra Micro Watershed I.W.M.P. Water Harvesting Structure XII Batch No. III West Garo Hills Name of Work: CC Check dam with Channel

Name of Watershed: W/shed IWMP Project No XII Batch III IWMP

Village: Lower Aju

Block : Gambegre C. & RD District: West Garo Hills.





Name of activities:- Water Harvesting structure at Amingokgre.

Project: IWMP-XI. Batch – III,

Name of watershed: - Balmrik Micro watershed

District : West Garo Hills

Name of actrivities :- Irrigation cum Check Dam.

Project: IWMP-XI. Batch – III,

Name of watershed: - Balmrik Micro watershed

District: West Garo Hills







PARTICIPATORY RURAL APPRAISAL, WEST GARO HILLS

•PRA TOOLS:

- -RESOURCE MAPPING
- -SOCIAL MAPPING
- -VENN DIAGRAM
- -LIVELIHOOD SEASONALITY MAPPING
- -ACTIVITY PRIORITIZATION

NAME OF PROJECT: IWMP-XIV

NAME OF MICROWATERSHED: DENDAM

BLOCK: DALU


VILLAGE: THOKPARA




Farm Pond at Wah Langdeng Watershed, West Jaintia Hills, B-III (IWMP-VII)



Agro-Horti Plantation at Wah Langdeng Watershed, West Jaintia Hills, B-III (IWMP-VII)





Terracing - Umtianglam Watershed West Khasi Hills, B-II (IWMP – III)

Wet Terracing - Umnongliput Umsier Watershed West Khasi Hills B-II (IWMP – VII)



Dug Out Pond at Rangmai Aruakgre under Reso Watershed (IWMP-V), Chokpot Block, South Garo Hills





(BEFORE) (AFTER)

CHECK DAM AT LAMLYER UNDER UMDIH WATERSHED IWMP-XI,EAST KHASI HILLS COORDINATES - N25°31′05.0" E091°54′47.5"

No of Beneficiary- 3 Nos





Tailoring Training at Dabit Ampangdam (IWMP-III), South Garo Hills